

American University

Maps Home | Main Campus | Tenley | 4200 Office | New Mexico | Brandywine

click here for html version of map

DIRECTIONS

American University is located on Ward Circle, at the intersection of Massachusetts and Nebraska Avenues, NW, in Washington, DC.

BY CAR

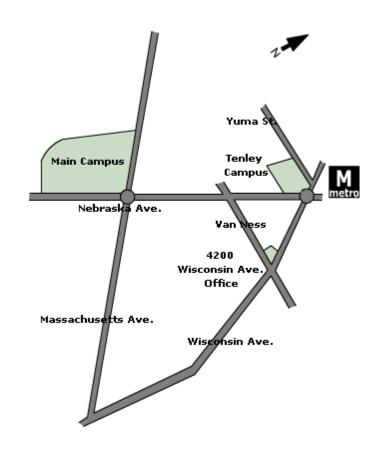
From northeast of Washington (New York, Philadelphia, Baltimore), follow Interstate 95 south to Interstate 495 west toward Silver Spring. See from Interstate 495 (Capital Beltway).

From south or west of Washington (Norfolk, Richmond, Charlottsville) follow interstate 95 north or Interstate 66 east to Interstate 495, the Capital Beltway. Follow Interstate 495 north. See from Interstate 495 (Capital Beltway).

From northwest of Washington (western Pennsylvania, western Maryland), follow Interstate 270 south. Where Interstate 270 divides, follow the right-hand branch toward norther Virginia (not towards Washington). Merge with Interstate 495, the Capital Beltway, and soon afterwards take exit 39, River Road. See from Interstate 495 (Capital Beltway).

From Interstate 495 (Capital Beltway), take exit 39 and carefully follow the signs for River Road (Maryland Route 190) east toward Washington. Continue east on River Road to the fifth traffic light. Turn right onto Goldsboro Road (Maryland Route 614). At the first traffic light, turn left onto Massachusetts Avenue (Maryland Route 396). Continue on Massachusetts Avenue for about two miles, through the first traffic circle (Westmoreland Circle). About on mile further on, enter a second traffic circle (Ward Circle). Take the first right turn out of the circle, onto Nebraska Avenue. The campus is on your right.

From Nebraska Avenue, you may enter the university's visitor parking lot by turning left at the first traffic light onto New Mexico Avenue and then left into the parking lot adjacent to the Metropolitan Memorial United Methodist Church. Or you may drive directly onto the campus by driving past the first traffic light on Nebraska Avenue and turning right at the first gate. Very shortly, you will see a campus map on the right. It will direct you to the The Admissions Welcome Center, located in Centennial Hall.



BY METRO BUS OR RAIL Metro Map

From Union Station, National Airport or downtowashington: Washington's Metrorail opens 5:30 a.m. weekdays 8:00 a.m. weekends. It closes at midnight Sunday to Thursday. Friday and Saturday nights, it stays open until 2:00 a.m. The clo Metro stop to American University is Tenleytown/AU (also ca Tenley Circle) on the Red Line. Metro buses run regularly from Te Circle to American's campus, less than a mile away. Metro can you information on specific route and timetables for buses and tra Call its information service at (202) 637-7000, or you can contact Admissions Office for a free AU shuttle pass and schedule informa for AU's campus shuttle.

Useful links:*

American University Facilities Guide

DCMAPS

MapQuest

Maps On Us

Microsoft Expedia Maps

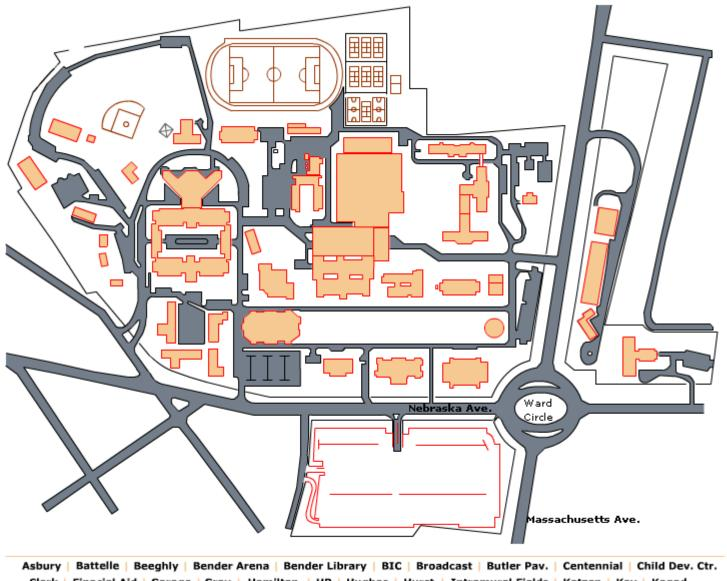
Yahoo! Maps

*Inclusion of external links does not indicate endorsement by the University.



AU main campus map (building names are at bottom)

Maps Home | Main Campus | Tenley | 4200 Office | New Mexico | Brandywine



Asbury | Battelle | Beeghly | Bender Arena | Bender Library | BIC | Broadcast | Butler Pav. | Centennial | Child Dev. Ctr.

Clark | Finacial Aid | Garage | Gray | Hamilton | HR | Hughes | Hurst | Intramural Fields | Katzen | Kay | Kogod

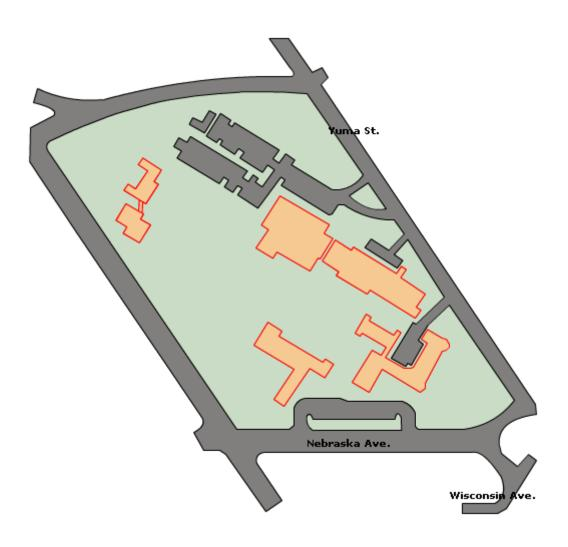
Kreeger | Leonard | Letts-Anderson | Mary Graydon | McCabe | McDowell | McKinley | Nebraska Hall | Nebraska Lot

Osborn | President | Public Safety | Reeves | Rockwood | Roper | SIS | SIS Annex | Tennis & BBall | Ward | Watkins

*entire campus is wireless enabled

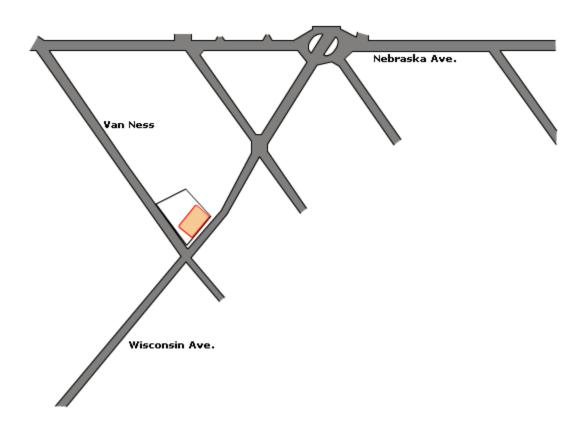


Tenley Campus Map





4200 Wisconsin Ave. Office





New Mexico Office





Brandywine Office

